

Federal Aviation Administration BECKLEY AIRPORTS FIELD OFFICE 176 Airport Circle, Room 101

Beaver, West Virginia 25813 Telephone: (304) 252-6216

Fax: (304) 253-8028

December 6, 2021

Mr. Mike Stewart, Executive Director Roanoke-Blacksburg Regional Airport 5202 Aviation Drive, N.W. Roanoke, VA 24012

Re: Federal Aviation Administration (FAA) Finding for the Proposed Nordt Property Acquisition at Roanoke-Blacksburg Regional Airport (ROA)

Dear Mr. Stewart:

Enclosed is one copy of the Finding of No Significant Impact (FONSI) for the proposed Nordt Property Acquisition at ROA. The Environmental Assessment evaluated acquisition of a 7.97-acre parcel and potential future development including demolition of existing structures and construction of an approximately 35,000-square foot air cargo building, 33,250-square foot apron expansion, and 70,000-square foot truck dock and vehicular parking lot.

This Federal environmental approval is a determination by the approving official that the requirements imposed by applicable environmental statutes and regulations have been satisfied by a FONSI. However, it is not an approval of the Federal action approving the funding of eligible items for this project, nor approval of the air space review, or the unconditional approval Airport Layout Plan (ALP) revision for development actions subject to FAA approval authority. These decisions remain with the FAA Washington Airports District Office.

In accordance with the National Environmental Policy Act (NEPA) of 1969 and FAA Order 5050.4B Implementing Instructions for Airport Actions, you are required to publish a notice of availability (NOA) of the FONSI and Final EA. Please refer to 40 CFR 1506.6 (b) and FAA Order 5050.4B, section 807 for the announcement methods. Also please forward a proof of publication of the NOA and one (1) electronic copy of the completed document to this office for our files.

Thank you for your efforts in completing this action. If you have any questions or comments please contact me at Susan.Stafford@faa.gov or (304) 252-6216.

Sincerely,

Susan B. Stafford

**Environmental Protection Specialist** 

#### Enclosures

cc: Laura Stevens, AICP, Senior Env. Planner, Parrish and Partners, LLC (w/encl via email)
Jamie Fuller, P.E., FAA (w/encl via email)
Stephen Smiley, DOAV (w/encl via email)



## FINAL SHORT ENVIRONMENTAL ASSESSMENT FORM

for Proposed Property Acquisition and Future Air Cargo Development



## DEPARTMENT OF TRANSPORTATION FEDERAL AVIATION ADMINISTRATION

#### FINDING OF NO SIGNIFICANT IMPACT (FONSI)

#### Location

Roanoke-Blacksburg Regional Airport (ROA) Roanoke, Virginia

#### **Project Description**

ROA is proposing acquisition of a 7.97-acre parcel (Nordt Property) for the future development of an air cargo facility. The parcel, located at1420 Coulter Drive NW, is southeast of Runway 6-24. It is partially wooded to the north and includes a manufacturing building, former aircraft hangar, vehicular parking, and grassed/landscaped areas. The parcel is currently leased and used as a jewelry manufacturer/offices.

Although there are no specific plans for the demolition or reuse of the existing buildings on the proposed site, the draft Airport Layout Plan (ALP) indicates removal of these structures for cargo apron expansion. Future development of the site includes approximately 35,000-square foot air cargo building, 33,250-square foot apron expansion, and 70,000-square foot truck dock and vehicular parking lot. The proposed acquisition would result in one business relocation.

#### **Proposed Federal Action**

ROA is requesting the following federal actions associated with the proposed project:

- Determination under 49 U.S.C. § 47107 relating to the eligibility of the proposed project elements for Federal funding under the Airport Improvement Program (AIP) (this decision does not determine eligibility or availability of potential funds) and/or determinations under 49 USC § 40117, as implemented by 14 CFR 158.25, to impose and use passenger facility charges (PFCs) collected at the airport to assist with construction of potentially eligible development items shown on the ALP, and;
- Unconditional approval of ROA's updated ALP for the development actions subject to FAA approval authority, pursuant to 49 U.S.C. § 40103(b), and § 47107(a)(16), including the proposed cargo facility, truck dock, and associated apron expansion; and determination on, and approval of, the effects of the Proposed Action upon the safe and efficient utilization of navigable airspace pursuant to 49 U.S.C. § 444718 and 14 CFR Parts 77 and 157.

On October 5, 2018, HR 302, the "FAA Reauthorization Act of 2018" (the Act) was signed into law (P.L. 115-254). In general, Section 163(a) limits the FAA's authority to directly or indirectly regulate an airport operator's transfer or disposal of certain types of airport land. Section 163(d) of the Act limits the FAA's review and approval authority for ALP's to those portions of ALP's or ALP revisions that:

- 1. Materially impact the safe and efficient operation of aircraft at, to, or from the airport;
- 2. Adversely affect the safety of people or property on the ground adjacent to the airport as a result of aircraft operations; or

3. Adversely affect the value of prior Federal investments to a significant extent.

In reviewing the ALP change for the proposed cargo development area, FAA has determined that the aircraft apron expansion may materially impact the safe and efficient operation of aircraft at, to, or from the airport due to a proposed alteration to an aircraft movement area. FAA has also determined that the aircraft apron expansion would not adversely affect the safety of people or property on the ground adjacent to the airport as a result of aircraft operations; therefore, the FAA maintains legal authority to approve or disapprove changes to the ROA ALP to reflect the proposed aircraft apron expansion.

In addition, FAA has determined that the proposed air cargo building, truck dock, and automobile parking would have no impact on aircraft operations at, to, or from the airport and would not adversely affect the safety of people or property on the ground adjacent to the airport as a result of aircraft operations. The FAA no longer retains the legal authority to approve or disapprove changes to the ROA ALP to reflect these components of the project; however, since these components of the Proposed Action are required enabling projects to allow the development subject to federal approval to proceed, they were retained for full analysis as part of the sponsor's Proposed Action in the Environmental Assessment (EA) prepared subject to the National Environmental Policy Act of 1969 (NEPA) and incorporated as part of this FONSI.

#### Purpose and Need

The purpose of the proposed project is to acquire a parcel of property, located adjacent to existing UPS and FedEx cargo facilities, for development of future airport facilities. The proposed project is needed to accommodate future air cargo development as identified on the ROA ALP.

#### **Alternatives**

Only the Preferred Alternative and the No Action Alternative were evaluated in the EA.

Alternative #1 (Preferred Alternative): The Preferred Alternative is identified as the Proposed Action for the EA. The Preferred Alternative, as described above, includes the acquisition of a 7.97-acre parcel (Nordt Property). This parcel is bordered by airport property on three (3) sides. It is a pocket of non-airport property that has been identified for purchase and development by ROA. No alternate sites were considered as the location best meets ROA's goals for future air cargo development by allowing for either expansion by existing cargo tenants or occupancy by a new tenant. Future development of air cargo facilities includes approximately 35,000-square foot air cargo building, 33,250-square foot apron expansion, and 70,000-square foot truck dock and vehicular parking lot.

#### **Alternative #2 (No Action Alternative):**

Under the No-action Alternative, ROA would not acquire the 7.97-acre parcel, nor would they develop additional air cargo facilities. With this alternative, no action would be taken to meet the project's Purpose and Need of accommodating airport growth and development.

#### **Discussion**

The Environmental Assessment (EA) addresses the effect of the Proposed Action on the quality of the human and natural environment and is made a part of this Finding. The following impact analysis highlights the more thorough analysis presented in the document.

#### **Air Quality**

ROA is in attainment for all National Ambient Air Quality Standards (NAAQS). Future construction activities at the proposed site would be anticipated to last 15 to 18 months and include construction of a 35,000-square foot air cargo building, 33,250-square foot apron expansion, and a 70,000-square foot truck dock/vehicular parking lot. Given the attainment status, and small area of impact (approximately 3.2 to 6.8 acres), a comparative analysis based on prior modeling results performed with the Airport Construction Emissions Inventory Tool (ACEIT) was conducted. The analysis demonstrated that project-related construction emissions would be less than the *de minimis* thresholds established for each of the criteria air pollutants.

The proposed acquisition of the Nordt Property would not affect aircraft operations at ROA. Although no tenant is currently identified for future development of the site, it is assumed that the increase in aircraft operations associated with a future cargo facility would fall within the activity levels projected in the most recent ROA aviation activity forecasts (approved by FAA February 6, 2020). ROA currently supports approximately 53,000 annual operations and nearly 350,000 enplanements. Forecasts project a nominal 1.1 percent average compound growth (2,156 operations) in itinerant air carrier/commuter/air taxi operations from base year (2019) to +10 year (2029). Activity tonnage of cargo/mail is anticipated to increase at approximately 3 percent annually.

Although it is currently unknown if the project site would be developed as an expansion of the existing cargo facilities located just to the east, or for a new tenant, the facility would not be anticipated to result in more than a minimal increase in total aircraft operations or a change in the size of aircraft operating at ROA. Cargo operations account for an estimated 1,144 annual operations, or approximately 2.1 percent of total aircraft operations at ROA. Forecast operations, cargo activity would be anticipated to increase by 150 operations annually (or fewer than 3 operations per week) over the current estimated 1,144 operations, and only a portion of this activity increase would be attributable to a future expansion of cargo facilities at the project site. Thus, emissions are anticipated to remain below established *de minimis* thresholds. The Proposed Action will therefore not have a significant impact on air quality.

#### **Biological Resources**

The US Fish and Wildlife Service (USFWS) Information for Planning and Conservation (IPaC) website was reviewed for a list of federally protected species known to occur or potentially occur in Roanoke County. Five species were identified including one (1) aquatic species, two (2) bat species, and two (2) vegetation species. Further coordination with the USFWS identified no species within the Proposed Action footprint.

The Virginia Fish and Wildlife Information Service (VaFWIS) interactive mapping application was also reviewed to identify state threatened or endangered species known or likely to occur within a three-mile radius of the proposed project site. The VaFWIS Search Report identified

thirteen (13) state threatened or endangered species likely to occur in the vicinity of the project site, including six (6) aquatic species, three (3) bird, three (3) bat species, and one (1) insect species; however, no observations of listed species were located within a ¼-mile radius of the project site, nor were predicted aquatic or terrestrial habitats for listed species identified.

The project area is surrounded by the existing airfield, airport development, and commercial development, minimizing the likelihood that any federal, or state listed species will be impacted by the proposed future development. It is anticipated that the Proposed Action would have no significant impact on federally or state protected species.

#### Hazardous Materials, Solid Waste, and Pollution Prevention

The project site/owner, John C. Nordt Company Inc. was identified in multiple hazardous waste databases. The listings are associated with various registrations and permits for the site rather than unresolved violations or releases. A Phase I Environmental Site Assessment (ESA) prepared for the site identified two (2) Recognized Environmental Conditions (RECs), the use of chemicals and heavy metals, and a 4,000-gallon diesel underground storage tank (UST). The ESA also identified an ammonia aboveground storage tank (AST). The ESA recommended limited subsurface sampling at a minimum of six (6) locations down-gradient from the on-site UST and a vapor intrusion assessment of the facility; surveys for asbestos and lead based paint in on-site structures; and removal of the AST, UST, incinerator/furnace, and other specialized equipment prior to change of use or demolition/construction activities.

A subsurface assessment placed two (2) Geoprobe borings around the UST and four (4) borings down-gradient of the UST as well as installed four (4) sub-slab vapor collection points in the building. The soil samples from the borings were analyzed for a combination of total petroleum hydrocarbons (TPH) diesel range organics (DRO), Resource Conservation and Recovery Act (RCRA) 8 Metals, and volatile organic compounds (VOCs). THP-DRO sample concentrations were below laboratory detection limits. Seven (7) of eight (8) RCRA-8 metals were reported above quantitation levels with arsenic exceeding residential screening values in two locations and industrial screening values in one location. None of the remaining metals concentrations exceeded screening levels. Based on the lack of fill material the arsenic may be naturally occurring and was encountered at four (4) to five (5) feet depths. Potential for exposure at this depth is considered low. Only one VOC compound was detected; however, the concentration was well below screening levels. The vapor intrusion assessment detected combinations of nineteen (19) different VOCs. Concentrations were below screening levels. Based on the low concentrations of metals and VOCs reported in soil and soil vapor impacts related to the UST and historical/current use of the property do not appear to have significantly impacted the subject site. Given the commercial use of the site and availability of public water, the risk to human health and the environment is considered to be acceptably low.

Although development plans are uncertain, the contractor selected to construct the future cargo facility would be responsible for conducting demolition of the existing structures including proper removal of any potentially hazardous materials including potential asbestos and/or lead based paint in accordance with all local, state, and federal guidelines. Additionally, the AST, UST, incinerator/furnace, and other specialized equipment would be removed from the site prior

to demolition or construction activities and properly disposed. Any potential contaminated soils would also be removed and remediated in accordance with local, state, and federal guidelines.

Construction and daily operation of the proposed future development would not be anticipated to produce a significant amount of solid waste. Any merchantable trees, including pulpwood or saw timber, would be salvaged prior to the beginning of construction, and slash would be chipped/shredded and removed rather than being burned on-site. Solid waste generated during the project could be disposed of at the Roanoke County Landfill, located five (5) miles southeast of the Airport. Based on commitments for handling and disposing of hazardous and solid waste, as well as implementation of pollution prevention measures in accordance with the ROA stormwater pollution prevention plan (SWPPP), and development and implementation of a project specific SWPPP for land disturbance over one acre, there will be no significant impacts associated with hazardous waste, solid waste and pollution prevention.

#### Historic, Architectural, Archeological, and Cultural Resources

The proposed site is partially wooded that has been previously impacted during construction of two (2) on-site buildings and parking areas. Coordination with the Virginia Department of Historic Resources (DHR) resulted in concurrence with the determination that no previously documented archaeological resources are located within the project area and, due to prior disturbance, it is unlikely that any intact archaeological deposits would be encountered during future development. DHR also concurred that no architectural properties eligible for, or included, in the National Register would be impacted by the proposed undertaking. The proposed undertaking will therefore not result in significant impacts to historic properties.

#### Land Use

The proposed property acquisition is located on a partially developed/partially wooded site surrounded by existing Airport property. Development of this site would not result in disruption of communities, relocation of residences, or impacts to natural resource areas. The proposed site to be acquired is currently leased. The business relocation and 7.97 acres of property acquisition would be completed in accordance with the *Uniform Relocation and Assistance and Real Property Acquisition Policies Act of 1970*, as amended (Uniform Act). Those being relocated would receive the full benefits entitled under the Uniform Act, including fair market value compensation for the acquired property and equitable compensation normally associated with relocating. In accordance with Title VI of the Civil Rights Act of 1966, the FAA shall provide relocation advisory assistance to all eligible persons without discrimination. Review of the Roanoke Economic Development and City of Roanoke Owned Available Property websites indicates that, at the time of this EA, sufficient buildings are available for lease or new development in close proximity to ROA.

A 1979 plat of the Nordt property to be acquired identifies the northeast corner as being set aside for use as a retention pond. Based on coordination with City of Roanoke Planning, Building & Development staff, the 1979 restrictive covenant regarding a retention pond is unnecessary if the stormwater management requirements of State Code section 9VAC25-870-66 Water Quantity are met by the proposed development. Through compliance with the Uniform Act and 9VAC25-870-66 no significant land use impacts will be incurred by the Proposed Action.

#### Noise and Noise-Compatible Land Use

Noise impacts may result from the future construction of an air cargo building, apron expansion, and truck dock/vehicular parking lot; however, these impacts would be temporary in nature and their degree of impact would subside as construction concludes. Construction of the proposed cargo development is anticipated to take 15 to 18 months. The project site is located within a business and industrial area immediately adjacent to the airport. The closest residence is located approximately 0.35 mile (1,850 feet) east. Distance would rapidly attenuate noise, and it is not anticipated that construction would occur close enough to existing residential areas or noise sensitive receptors to cause disturbances.

UPS currently operates the Boeing 757-200, which is also designated as the critical aircraft at ROA. It is assumed that any increase in aircraft operations associated with future development of the site as an air cargo facility would be accounted for within the activity levels projected in the most recent ROA aviation activity forecasts. These forecasts project a nominal 1.1 percent average compound growth rate in itinerant air carrier/commuter/air taxi operations from base year (2019) to +10 year (2029). Cargo activity would be anticipated to increase by only 150 total operations annually (or fewer than three (3) operations per week) over the current estimated 1,144 annual operations. Only a portion of this activity increase would be attributable to a future expansion of cargo facilities at the project site. Review of the 20-year noise contours (2029) for ROA indicates that the 65 dBA noise contour is almost entirely located on existing airport property. Land use in the off-airport areas is identified as Airport Development or Vacant. No residential areas would be impacted. At approximately two (2) percent of the total annual operations at ROA, 150 additional cargo operations would have a minimal impact on ROA's noise contours; therefore, no significant noise impacts are anticipated for the Proposed Action.

#### Socioeconomics, Environmental Justice, and Children's Health and Safety Risks

The proposed parcel acquisition and future air cargo facility would be surrounded by existing Airport development and commercial businesses and would not impact public service demands or induce shifts in population growth. The business relocation and 7.97 acres of property acquisition would be completed in accordance with the Uniform Act. Those being relocated would receive the full benefits entitled under the Uniform Act, including fair market value compensation for the acquired property and equitable compensation normally associated with relocating.

Additional vehicle trips would be anticipated to result from proposed future construction of a cargo facility. Spread out over the 15 to 18-month construction period, trips to the site would be anticipated to conservatively result in fewer than two tractor trailer deliveries per week, approximately three trucks with construction materials per day, and approximately fifty (50) daily vehicle trips by construction workers to/from the site, or less than half of the daily vehicle trips associated with the current use of the site. Traffic impacts would be temporary in nature, ending when construction concludes, and would not be anticipated to result in significant traffic congestion in the vicinity of the airport.

Expansion of the adjacent cargo facilities, or addition of a new cargo tenant, would not be anticipated to impact the level of service on Airport Road NW. Airport Road NW, in the vicinity of the parcel, currently has an annual average daily traffic ranging from 6,200 to 12,000 vehicles.

Surface traffic related to the proposed future cargo development would be replacing existing vehicular use of the site, or approximately 125 vehicle trips per day. Future vehicular use of the site is anticipated to be similar to existing traffic patterns at ROA.

The percentage of minority populations in the vicinity of the proposed site are lower than both Roanoke City and Virginia, while the percentage of low income populations in the vicinity of the proposed site are higher than both Roanoke City and Virginia. No disproportionate impacts to environmental justice populations are anticipated to result from the Proposed Action, as impacts would be limited to areas immediately adjacent to the site and airport property. The closest residence is located approximately 0.3 mile east of the site, off of Anchor Drive. The Proposed Action will not have significant impacts on socioeconomics, environmental justice, and children's health and safety risks.

#### **Water Resources**

#### Wetlands

No USFWS National Wetland Inventory (NWI) wetlands or surface waters are identified on site. No streams or wetlands were identified during a field survey. As no jurisdictional features were encountered, a U.S. Army Corps of Engineers permit will not be required for the Proposed Action. No significant impacts to wetlands are anticipated through implementation of the Proposed Action.

#### Surface Waters

The proposed project would be constructed in accordance with ROA's existing stormwater pollution prevention plan (SWPPP) and National Pollutant Discharge Elimination Systems (NPDES) permit, which will continue to protect water quality in the vicinity of the airport. During construction, sediment transport and potential impacts to off-site surface waters would be minimized by implementing Best Management Practices (BMPs), such as silt fencing and the use of check dams in ditches to catch sediment. In addition, efforts would be made to schedule construction operations to minimize the exposure of excavated areas and re-vegetate these areas as soon as possible after grading. Future development over one-acre will require coverage under the Virginia Stormwater Management Program General Permit for Discharges of Stormwater for Construction Activities (VAR10) including a project specific SWPPP. No significant impacts to surface waters are anticipated through implementation of the Proposed Action.

#### **Other Impact Categories**

Additional categories addressed in the EA include, but are not limited to, climate, coastal resources, Department of Transportation Section 4(f) resources, farmlands, natural resources and energy supply, visual effects, floodplains, and wild and scenic rivers. It is the FAA's finding that the Proposed Action will not have any significant effects on any of the above noted categories.

#### **Mitigation Measures/Conditions of Approval**

The FAA is conditioning approval of the Proposed Action upon implementation of the measures outlined below.

Conduct property acquisition and relocation in accordance with the *Uniform Relocation and Assistance and Real Property Acquisition Policies Act of 1970*, as amended.

Temporary impacts from future construction should be mitigated by the Sponsor's proposed adherence to applicable BMPs specified in FAA AC 150/5370-10, *Standards for Specifying Construction of Airports*, Item P-156, "Temporary Air and Water Pollution, Soil Erosion, and Siltation Control."

Comply with the NPDES Construction Stormwater General Permit for future construction.

Apply for coverage under the Virginia Stormwater Management Program General Permit for Discharges of Stormwater for Construction Activities (VAR10).

Develop and implement a project-specific SWPPP and Stormwater Management Plan, if required, for future construction.

Develop and implement a project-specific Erosion and Sediment Control Plan for future construction.

Comply with the requirements of State Code section 9 VAC 25-870-66 Water Quantity for any proposed development with over 10,000 square feet of land disturbance.

Comply with 9 VAC 5-50-60 et seq. of the *Regulations for the Control and Abatement of Air Pollution* for future construction.

Fuel burning equipment may require permitting in accordance with 9 VAC 5-80, Article 6, Permits for New and Modified Sources.

Prior to any demolition activities, complete assessments for asbestos and lead based paint. If encountered, remediate contamination in accordance with local, state and federal guidelines including 9 VAC 20-81-620 and 9 VAC 20-60-261.

Remove existing AST, UST, incinerator/furnace, and other specialized equipment prior to change of use or demolition/construction in accordance with local, state and federal guidelines.

Remove and remediate any contaminated soils in accordance with local, state, and federal guidelines.

Conduct a geological assessment for sinkholes and other related karst features prior to future development.

Acquire a land disturbance permit from the City of Roanoke for future construction.

All required permits and approvals for the Proposed Action must be obtained prior to development.

#### **Public Involvement**

A public notice was published in the *Roanoke Times* on October 17, 2021. Copies of the draft EA were made available for the public to review at South County Library, 6303 Merriam Road, Roanoke, VA 24018-0798; The Roanoke-Blacksburg Regional Airport, 5202 Aviation Drive, Roanike, VA 2412; and electronically at <a href="https://www.flyroa.com/airport-info">https://www.flyroa.com/airport-info</a>. The thirty (30) day review period ended on November 16, 2021. No comments were received from the public during the review period.

One comment letter was received from the Virginia Department of Environmental Equality (DEQ). The DEQ provided recommendations for the Proposed Action which are summarized in the Mitigation Measures/Conditions of Approval discussion above. The DEQ stated that, provided activities are performed in accordance with recommendations identified in the letter, the Proposed Action is unlikely to have significant impacts on ambient air quality, important farmland, forest resources and wetlands. It is also unlikely to adversely affect species of plant or insects listed by state agencies as rare, threatened, or endangered. This letter is summarized in Section 7, and included in Attachment 10, of the EA.

#### **Conclusion and Approval**

I have carefully and thoroughly considered the facts contained in the attached EA. Based on that information, I find the proposed Federal action is consistent with existing national environmental policies and objectives of Section 101(a) of the National Environmental Policy Act of 1969 (NEPA) and other applicable environmental requirements. I also find the proposed Federal action will not significantly affect the quality of the human environment or include any condition requiring any consultation pursuant to section 102(2)(C) of NEPA. As a result, FAA will not prepare an EIS for this action.

Recommended:	Susan Stafford Environmental Specialist	
Approved:	MATTHEW DIGIULIAN	Digitally signed by MATTHEW DIGIULIAN Date: 2021.12.06 11:30:31 -05'00'
	Matthew DiGiulian Manager, Beckley AFO	Date
Disapproved:	Matthew DiGiulian Manager, Beckley AFO	Date



#### FEDERAL AVIATION ADMINISTRATION

## **EASTERN REGION**AIRPORTS DIVISION

# Short Environmental Assessment Form for AIRPORT DEVELOPMENT PROJECTS



Airport Name:	Roanoke-Blacksburg Regional Airport	Identifier: ROA
Project Title:	Proposed Property Acquisition and Future Air Cargo [	Development
This Environm Responsible FA	ental Assessment becomes a Federal document when evalua AA official.	ated, signed, and dated by the
Responsible F	AX Official	12/6/2021 Date

#### **INSTRUCTIONS**

THIS FORM IS FOR <u>LIMITED</u> USE ON SPECIFIC TYPES OF PROJECTS. AIRPORT SPONSORS MUST CONTACT YOUR LOCAL AIRPORTS DISTRICT OFFICE (ADO) ENVIRONMENTAL PROTECTION SPECIALIST (EPS) BEFORE COMPLETING THIS FORM.

This form was prepared by FAA Eastern Region Airports Division and can only be used for proposed projects in this region.

**Introduction:** This Short Environmental Assessment (EA), is based upon the guidance in Federal Aviation Administration (FAA) Orders 1050.1F – *Environmental Impacts: Policies and Procedures*, and the *Environmental Desk Reference for Airport Actions* and 5050.4B – *NEPA Implementing Instructions for Airport Actions*. These orders incorporate the Council on Environmental Quality's (CEQ) regulations for implementing the National Environmental Policy Act (NEPA), as well as US Department of Transportation environmental regulations, and other applicable federal statutes and regulations designed to protect the Nation's natural, historic, cultural, and archeological resources. The information provided by sponsors, with potential assistance from consultants, through the use of this form enables the FAA ADO offices to evaluate compliance with NEPA and the applicable special purpose laws.

Use: For situations in which this form may be considered, refer to the APPLICABILITY Section below. The local ADO has the final determination in the applicability of this form to a proposed Federal Action. Proper completion of the Form will allow the FAA to determine whether the proposed airport development project can be processed with a short EA, or whether a more detailed EA or EIS must be prepared. If you have any questions on whether use of this form is appropriate for your project, or what information to provide, we recommend that you contact the environmental specialist in your local ADO.

This Form is to be used in conjunction with applicable Orders, laws, and guidance documents, and in consultation with the appropriate resource agencies. Sponsors and their consultants should review the requirements of special purpose laws (See 5050.4B, Table 1-1 for a summary of applicable laws). Sufficient documentation is necessary to enable the FAA to assure compliance with <u>all</u> applicable environmental requirements. Accordingly, any required consultations, findings or determinations by federal and state agencies, or tribal governments, are to be coordinated, and completed if necessary, prior to submitting this form to FAA for review. Coordination with Tribal governments must be conducted through the FAA. We encourage sponsors to begin coordination with these entities as early as possible to provide for sufficient review time. Complete information will help FAA expedite its review. This Form meets the intent of a short EA while satisfying the regulatory requirements of NEPA for an EA. Use of this form acknowledges that all procedural requirements of NEPA or relevant special purpose laws still apply and that this form does not provide a means for circumvention of these requirements.

Submittal: When using this form for an airport project requesting *discretionary funding*, the documentation must be submitted to the local ADO by April 30<sup>th</sup> of the fiscal year preceding the fiscal year in which funding will be requested. When using this form for an airport project requesting *entitlement funding*, the documentation must be submitted to the local ADO by November 30<sup>th</sup> of the fiscal year in which the funding will be requested.

Availability: An electronic version of this Short Form EA is available on-line at <a href="http://www.faa.gov/airports/eastern/environmental/media/C10.DOC">http://www.faa.gov/airports/eastern/environmental/media/C10.DOC</a>. Other sources of environmental information including guidance and regulatory documents are available on-line at <a href="http://www.faa.gov/airports\_airtraffic/airports/environmental">http://www.faa.gov/airports\_airtraffic/airports/environmental</a>.

#### **APPLICABILITY**

Local ADO EPSs make the final determinations for the applicability of this form. If you have questions as to whether the use of this form is appropriate for your project, contact your local EPS <u>BEFORE</u> using this form. Airport sponsors can consider the use of this form if the proposed project meets either Criteria 1 or Criteria 2, 3, and 4 collectively as follows:

- 1) It is normally categorically excluded (see paragraphs 5-6.1 through 5-6.6 in FAA Order 1050.1F) but, in this instance, involves at least one, but no more than two, extraordinary circumstance(s) that may significantly impact the human environment (see paragraph 5-2 in 1050.1F and the applicable resource chapter in the 1050.1F Desk reference).
- 2) The action is one that is not specifically listed as categorically excluded or normally requires an EA at a minimum (see paragraph 506 in FAA Order 5050.4B).
- 3) The proposed project and all connected actions must be comprised of Federal Airports Program actions, including:
  - (a) Approval of a project on an Airport Layout Plan (ALP),
  - (b) Approval of Airport Improvement Program (AIP) funding for airport development,
  - (c) Requests for conveyance of government land,
  - (d) Approval of release of airport land, or
  - (e) Approval of the use of Passenger Facility Charges (PFC).
- 4) The proposed project is not expected to have impacts to more than two of the resource categories defined in the 1050.1F Desk Reference.

#### This form cannot be used when any of the following circumstances apply:

- 1) The proposed action, including all connected actions, requires coordination with or approval by an FAA Line of Business of Staff Office other than the Airports Division. Examples include, but are not limited to, changes to runway thresholds, changes to flight procedures, changes to NAVAIDs, review by Regional Counsel, etc.
- 2) The proposed action, including all connected actions, requires coordination with another Federal Agency outside of the FAA.
- 3) The proposed action will likely result in the need to issue a Record of Decision.
- 4) The proposed action requires a construction period exceeding 3 years.

- 5) The proposed action involves substantial public controversy on environmental grounds.
- 6) The proposed project would have impacts to, or require mitigation to offset the impacts to more than two resources <sup>1</sup> as defined in the 1050.1F Desk Reference.
- 7) The proposed project would involve any of the following analyses or documentation:
  - a. The development of a Section 4(f) Report for coordination with the Department of the Interior.
  - b. The use of any Native American lands or areas of religious or cultural significance,
  - c. The project emissions exceed any applicable *de minimis* thresholds for criteria pollutants under the National Ambient Air Quality Standards, or
  - d. The project would require noise modeling with AEDT 2b (or current version).

If a project is initiated using this form and any of the preceding circumstances are found to apply, the development of this form must be terminated and a standard Environmental Assessment or Environmental Impact Statement (if applicable) must be prepared.

<sup>&</sup>lt;sup>1</sup> A resource is any one of the following: Air Quality; Biological Resources (including Threatened and Endangered Species); Climate; Coastal Resources; Section 4(f); Farmlands; Hazardous Materials, Solid Waste, and Pollution Prevention; Historical, Architectural, Archaeological, and Cultural Resources; Land Use; Natural Resources and Energy Supply; Noise and Noise-Compatible Land Use; Socioeconomics; Environmental Justice; Children's Environmental Health and Safety Risks; Visual Effects; Wetlands; Floodplains; Surface Waters; Groundwater; Wild and Scenic Rivers; and Cumulative Impacts.

#### **Complete the following information:**

#### **Project Location**

Airport Name: Roanoke-Blacksburg Regional Airport Identifier: ROA

Airport Address: 5202 Aviation Drive NW

City: Roanoke County: Roanoke State: VA Zip: 24012

#### **Airport Sponsor Information**

Point of Contact: Mr. David Jeavons, CPA, Director of Finance and Administration

Address: 5202 Aviation Drive, NW

City: Roanoke State: VA Zip: 24012

Telephone: (540) 362-1999 ext. 284 Fax:

Email: David.Jeavons@flyroa.com

#### **Evaluation Form Preparer Information**

Point of Contact: Ms. Laura Stevens, AICP

Company (if not the sponsor): Parrish and Partners, LLC

Address: 140 Stoneridge Drive, Suite 500

City: Columbia State: SC Zip: 29210

Telephone: (803) 978-7611 Fax: (803) 403-9317

Email: LStevens@parrishandpartners.com

#### 1. Introduction/Background:

The Roanoke-Blacksburg Airport, also known by the Federal Aviation Administration (FAA) identifier ROA, is located in Roanoke, Virginia, in the midwestern portion of the state (refer to **Figure 1**). The airport can be accessed from S-101 (Hershberger Road) via Aviation Drive NW and is located north of the interchange of Interstate 581 with Hershberger Road. This publicly owned and towered Airport is served by the 6,800-foot long Runway 6-24 and the 5,810 footlong Runway 16-34, which currently support approximately 53,000 annual operations and nearly 350,000 enplanements.<sup>2</sup> Airport users include commercial, corporate, general aviation, and military aircraft.

This EA will document the potential impacts associated with the proposed acquisition of a 7.97-acre parcel (Nordt Property) for the future development of an air cargo facility. ROA currently has two cargo tenants, FedEx and UPS. With each tenant conducting two operations per day, five and six days per week respectively, cargo operations account for an estimated 1,144 annual operations, or approximately 2.1 percent of total aircraft operations at ROA. One of the aircraft used by cargo operators is the Boeing 757-200, which is also designated as the critical aircraft at ROA. The critical aircraft is an important element in aviation planning, as it sets the dimensional requirements for airfield design and the size of certain airfield safety areas. The critical aircraft is the most demanding aircraft type, or grouping of similar aircraft, regularly using the airport.

<sup>&</sup>lt;sup>2</sup> FAA, APO Terminal Area Forecast Detail Report, ROA Forecast Issued January 2020.

As ROA is a federally obligated airport and federal funds may be utilized for the proposed property acquisition, the project is being evaluated to ensure that the action meets the requirements of the *National Environmental Policy Act* (NEPA). The proposed site, street address 1420 Coulter Drive NW and located southeast of Runway 6-24, is partially wooded to the north and includes a manufacturing building, former aircraft hangar, vehicular parking, and grassed/landscaped areas. The proposed site is currently leased and used as a jewelry manufacturer/offices. The facility is a conditionally exempt small quantity generator, meaning it generates no more than 220 pounds of hazardous waste monthly and meets other guidelines set by the US Environmental Protection Agency (EPA).

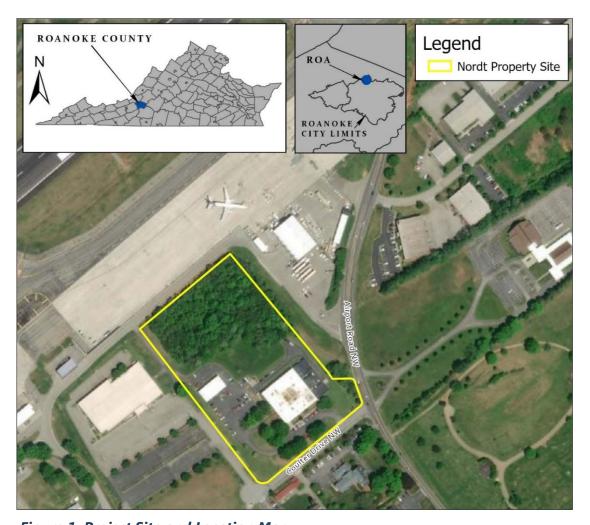


Figure 1: Project Site and Location Map

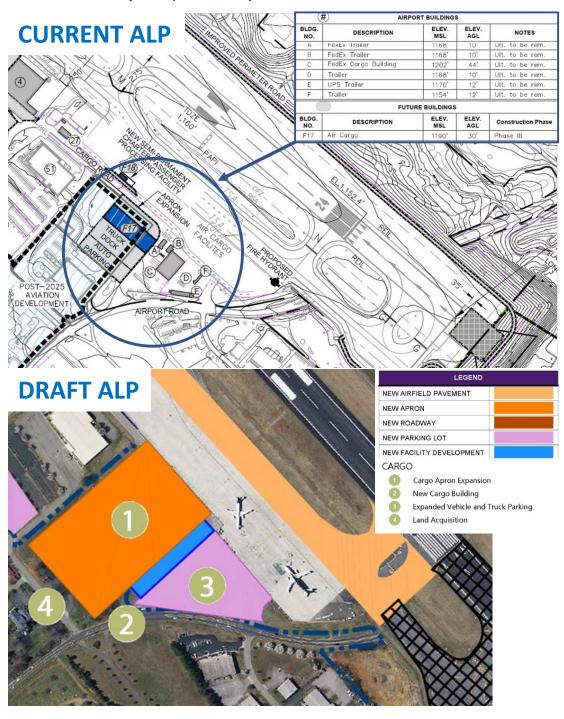
2. Project Description (List and clearly describe ALL components of project proposal including all connected actions). Attach a map or drawing of the area with the location(s) of the proposed action(s) identified:

ROA proposes to acquire property located southeast of Runway 6-24, adjacent to Airport Road NW and accessible by Coulter Drive NW. Project components include:

• acquisition of a 7.97-acre parcel (Nordt Property)

future development of the site for air cargo operations as identified on the current Airport
Layout Plan (approximately 35,000-square foot air cargo building, 33,250-square foot
apron expansion, and 70,000-square foot truck dock and vehicular parking lot; refer to
Figure 2). The site is also identified for future cargo development on the draft Airport
Layout Plan (ALP) being completed as part of the ongoing Master Plan Update.

Figure 2: Portions of Current ALP (Nov. 2009 through Revision 4, Feb. 2020) and Draft ALP (March 2021)



As shown in the "Notes" (Figure 2), the current ALP calls for the ultimate removal of the existing cargo building and trailers (Buildings A through F) located adjacent to the site to be acquired. Although there are no specific plans for the demolition or reuse of the existing buildings on the proposed site, the draft ALP does indicate removal of these structures for cargo apron expansion (refer to Figure 2, Area "1"). The proposed acquisition would result in one business relocation.

#### 3. Project Purpose and Need:

The purpose of the proposed project is to acquire an adjacent parcel of property for development of future airport facilities. The parcel is bordered on three sides by existing airport property. As depicted in **Figure 2**, the property to be acquired is located adjacent to existing UPS and FedEx cargo facilities and is identified for future air cargo development. The proposed project is needed to accommodate future airport development as identified on the ROA ALP (current and draft versions).

## 4. Describe the affected environment (existing conditions) and land use in the vicinity of project:

As discussed previously and shown in **Figure 1**, the northern portion of the proposed site is undeveloped and partially wooded. A manufacturing building, former aircraft hangar, and vehicular parking area are located to the south and the remainder of parcel is grassed/landscaped. The site is zoned Airport Development (AD; refer to **Figure 3**).

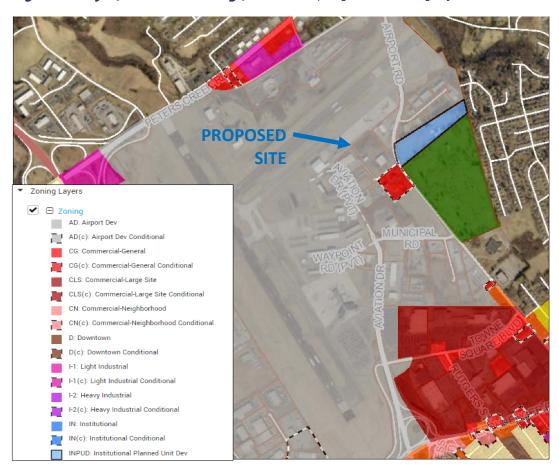


Figure 3: City of Roanoke Zoning for ROA (https://qisre.roanokeva.gov/js/)

The site elevation is highest at Coulter Drive NW and gently slopes downward toward the north, where it is bordered by the existing airfield and Runway 6-24. Land use surrounding the remaining portions of the site includes existing air cargo development, Airport Road NW, and New Life Christian Ministries (zoned Industrial Planned Unit Development) to the east, Coulter Drive NW and commercial businesses to the south (zoned Commercial-General Conditional), and an airport office building with associated vehicular parking on existing airport property to the west. The FAA's Virginia Regional Administrator's Field Office is located farther west on Municipal Road NW, adjacent to the general airport office building.

As depicted in **Figure 4**, the site is bordered by Airport Road (State Route [SR] 118). Based on information from the Virginia Department of Transportation (VDOT), traffic volumes on Airport Road range from an annual average daily traffic (AADT) volume of 6,200 vehicles on Segment 1, from Williamson Road (US 11) to Municipal Road, to 12,000 vehicles on Segment 3, from the Roanoke County/City of Roanoke boundary to Peters Creek Road (SR 117).

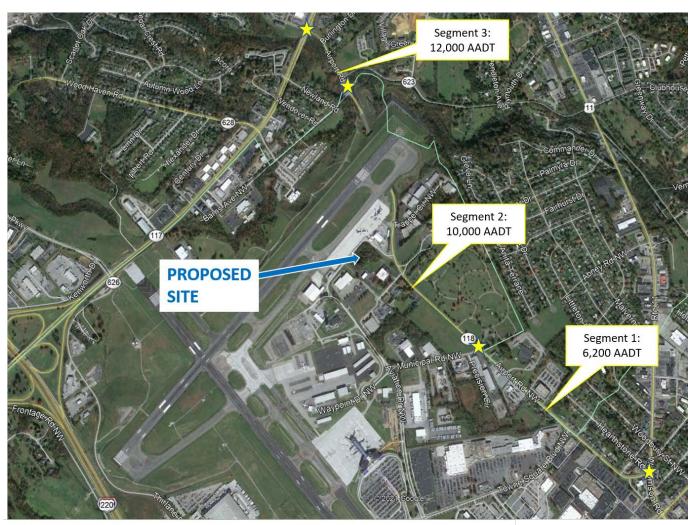


Figure 4: Annual Average Daily Traffic Estimates (https://www.virginiadot.org/info/resources/Traffic 2019/)

5. Alternatives to the Project: Describe any other reasonable actions that may feasibly substitute for the proposed project, <u>and</u> include a description of the "No Action" alternative. If there are no feasible or reasonable alternatives to the proposed project, explain why (attach alternatives drawings as applicable):

As described previously, the Nordt parcel is bordered by airport property on three sides. It is a pocket of non-airport property that has been identified for purchase and development by ROA, consistent with Airport Master Plan documents. No alternate sites were considered as the location best meets ROA's goals for future air cargo development by allowing for either expansion by existing cargo tenants or occupancy by a new tenant. Under the Preferred Alternative, the 7.97-acre site would be acquired by ROA for future development of an air cargo building, apron expansion, and additional truck/vehicular parking. The proposed site plan is depicted on the current ALP (**Figure 2**).

The No-action Alternative describes the existing condition of the Airport and is used as a baseline for comparison with the Preferred Alternative to determine potential impacts. Under the No-action Alternative, Roanoke-Blacksburg Regional Airport would not acquire the 7.97-acre parcel, nor would they develop additional air cargo facilities. With this Alternative, no action would be taken to meet the project's Purpose and Need of accommodating airport growth and development.

#### **Proposed Action**

The Preferred Alternative is identified as the Proposed Action for this EA in that it addresses the Purpose and Need of the project. Proposed Action components include:

- acquisition of a 7.97-acre parcel (Nordt property)
- future development of air cargo facilities (approximately 35,000-square foot air cargo building, 33,250-square foot apron expansion, and 70,000-square foot truck dock and vehicular parking lot)

Based on the current and draft versions of the ALP depicted in **Figure 2**, the proposed air cargo development would result in the addition of approximately 3.2 to 6.8 acres of impervious surfaces to the site and would be anticipated to take approximately 15 to 18 months to construct.

#### **Proposed Federal Action**

On October 5, 2018, HR 302, the FAA Reauthorization Act of 2018 (the Act) was signed into law (P.L. 115-254). Section 163(a) of the Act limits the FAA's authority to regulate an airport owner or operator's acquisition, use, lease, encumbrance, transfer, or disposal of land, any facility upon such land, or any portion of such land or facility. Responsibilities retained by the FAA include the authority:

- To regulate land or a facility acquired or modified using federal funding
- To ensure that an airport owner or operator pays not more than fair market value in the context of a commercial transaction for the acquisition of land or facilities on such land
- To exercise any authority contained in 49 U.S.C. § 40117, dealing with Passenger Facility Charges

Section 163(d) of the Act limits the FAA's review and approval authority for ALPs to those portions of ALPs or ALP revisions that:

- Materially impact the safe and efficient operation of aircraft at, to, or from the airport
- Adversely affect the safety of people or property on the ground adjacent to the airport as a result of aircraft operations
- Adversely affect the value of prior Federal investments to a significant extent

ROA is requesting the following federal action associated with the proposed project:

- 1. Determination under 49 U.S.C. § 47107 relating to the eligibility of the proposed project elements for Federal funding under the Airport Improvement Program (AIP) (this decision does not determine eligibility or availability of potential funds) and/or determinations under 49 USC § 40117, as implemented by 14 CFR 158.25, to impose and use passenger facility charges (PFCs) collected at the airport to assist with construction of potentially eligible development items shown on the ALP
- 2. Unconditional approval of ROA's updated ALP for the development actions subject to FAA approval authority, pursuant to 49 U.S.C. § 40103(b), and § 47107(a)(16), including the proposed cargo facility, truck dock, and associated apron expansion; and determination on, and approval of, the effects of the Proposed Action upon the safe and efficient utilization of navigable airspace pursuant to 49 U.S.C. § 444718 and 14 CFR Parts 77 and 157
- 6. Environmental Consequences Special Impact Categories (refer to the Instructions page and corresponding sections in 1050.1F, the 1050.1F Desk Reference, and the Desk Reference for Airports Actions for more information and direction. Note that when the 1050.1F Desk Reference and Desk Reference for Airports Actions provide conflicting guidance, the 1050.1F Desk Reference takes precedence. The analysis under each section must comply with the requirements and significance thresholds as described in the Desk Reference).

#### (A) AIR QUALITY

(1) Will the proposed project(s) cause or create a reasonably foreseeable emission increase? Prepare an air quality assessment and disclose the results. Discuss the applicable regulatory criterion and/or thresholds that will be applied to the results, the specific methodologies, data sources and assumptions used; including the supporting documentation and consultation with federal, state, tribal, or local air quality agencies.

**NO.** The proposed acquisition of the Nordt property would not affect aircraft operations at ROA. Although no tenant is currently identified for future development of the site, it is assumed that the increase in aircraft operations associated with a future cargo facility would fall within the activity levels projected in the most recent ROA aviation activity forecasts (approved by FAA February 6, 2020). These forecasts project a nominal 1.1 percent average compound growth (2,156 operations) in itinerant air carrier/commuter/air taxi operations from base year (2019) to +10 year (2029). Activity tonnage of cargo/mail is anticipated to increase at approximately 3 percent annually. Although it is currently unknown if the project site would be developed as an expansion of the existing cargo facilities (FedEx and UPS) located just to the east or for a new tenant, the facility would not be anticipated to result in more than a minimal increase in total aircraft operations or a change in the size of aircraft operating at ROA. Applying the same 2.1 percent share of total operations (refer to Section 1. Introduction/Background) to the 2029

forecast operations, cargo activity would be anticipated to increase by 150 operations annually (or fewer than 3 operations per week) over the current estimated 1,144 operations, and only a portion of this activity increase would be attributable to a future expansion of cargo facilities at the project site. Thus, emissions are anticipated to remain below established *de minimis* thresholds.

It is important to note that although the COVID-19 pandemic has had a significant impact on aviation worldwide, ROA is already seeing signs of recovery. In June 2021, 46,654 passengers used ROA as compared to a pre-COVID level of 61,827 passengers in December 2019 and a COVID level of 23,384 passengers in December 2020. Based on this rebound in aviation activity at ROA, it is anticipated that the 2020 FAA-approved forecasts of aviation activity remain realistic.

Construction-related air emissions are considered "direct" sources of emissions under the *Clean Air Act* General Conformity Rule and in attainment areas, such as Roanoke City and Roanoke County, can be reported for disclosure purposes under NEPA.<sup>3</sup> Sources of construction-related emissions include the exhaust from heavy equipment, delivery trucks, and construction worker vehicles traveling to and from the site; dust from earthwork/grading; equipment movement on unpaved areas; and, fugitive emissions from the storage/transfer of raw materials.<sup>4</sup>

Construction activities at the proposed site would be anticipated to last 15 to 18 months and include construction of a 35,000-square foot air cargo building, 33,250-square foot apron expansion, and a 70,000-square foot truck dock/vehicular parking lot.

As mentioned previously, the proposed project site is located in an area that is in attainment for all National Ambient Air Quality Standards (NAAQS). Given the attainment status, and small area of impact (approximately 3.2 to 6.8 acres), it was deemed appropriate to evaluate potential project-related construction emissions comparatively based on prior modeling results. For this effort, analysis performed with the Airport Construction Emissions Inventory Tool (ACEIT) on a larger similar project (two new buildings, aircraft parking apron, and associated development on a 40-acre site) at another airport was reviewed. This prior assessment demonstrated that project-related construction emissions would be less than the *de minimis* thresholds for each of the three construction seasons between 2019 and 2021. The highest annual emissions calculated were:

- Ozone (NOx) 56.8 tons/year (100 tons/year threshold)
- Ozone (VOC) 44.2 tons/year (50 tons/year threshold)

<sup>4</sup> Ibid.

- Carbon Monoxide, SO2 and NO2 57.0 tons/year (100 tons/year threshold)
- Particulate Matter (PM10) 1.8 tons (100 tons/year threshold)

<sup>&</sup>lt;sup>3</sup> FAA, Aviation Emissions and Air Quality Handbook, Version 3, p. 42, <a href="http://www.faa.gov/regulations-policies/policy-guidance/envir-policy/airquality-handbook/media/Air Quality Handbook Appendices.pdf">http://www.faa.gov/regulations-policies/policy-guidance/envir-policy/airquality-handbook/media/Air Quality Handbook Appendices.pdf</a> (June 21, 2016).

<sup>&</sup>lt;sup>5</sup> AECOM Technical Services, Inc., Short Environmental Assessment Form, Philadelphia International Airport, Consolidated Support Facilities, July 2018.

Based on these results from a comparable larger project, <sup>6</sup> it is anticipated that no adverse impacts to air quality would occur during construction of the proposed future air cargo facility on the 7.97-acre parcel (Nordt Property) proposed for acquisition at ROA.

(2) Are there any project components containing unusual circumstances, such as emissions sources in close proximity to areas where the public has access or other considerations that may warrant further analysis? If no, proceed to (c); if yes, an analysis of ambient pollutant concentrations may be necessary. Contact your local ADO regarding how to proceed with the analysis.

NO

- (3) Is the proposed project(s) located in a nonattainment or maintenance area for the National Ambient Air Quality Standards (NAAQS) established under the Clean Air Act?
  - **NO.** According to the *EPA Green Book*, Roanoke City and Roanoke County are in attainment for all criteria pollutants.
- 4) Are all components of the proposed project, including all connected actions, listed as exempt or presumed to conform (See FRN, vol.72 no. 145, pg. 41565)? If yes, cite exemption and go to (B) Biological Resources. If no, go to (e).

**N/A,** the proposed site is located within Roanoke City, which is in attainment for all NAAQS.

(5) Would the net emissions from the project result in exceedances of the applicable *de minimis* threshold (reference 1050.1F Desk Reference and the *Aviation Emissions and Air Quality Handbook* for guidance) of the criteria pollutant for which the county is in non-attainment or maintenance? If no, go to (B) Biological Resources. If yes, stop development of this form and prepare a standard Environmental Assessment.

N/A

#### (B) BIOLOGICAL RESOURCES

Describe the potential of the proposed project to directly or indirectly impact fish, wildlife, and plant communities and/or the displacement of wildlife. Be sure to identify any state or federal species of concern (Candidate, Threatened or Endangered).

1) Are there any candidate, threatened, or endangered species listed in or near the project area? Pursuant to Section 7 of the *Endangered Species Act* of 1973, as amended, the project area was evaluated for the presence of federally protected species or their suitable habitats. A USFWS Official Species Report was requested for the proposed project site (refer to **Attachment 1**). The USFWS Official Species Report <u>identified no species that may be affected by the Proposed Action</u>.

The US Fish and Wildlife Service (USFWS) Information for Planning and Conservation (IPaC) website was reviewed for a list of federally protected species known to occur or potentially occur in Roanoke County (refer to **Attachment 1**). Listed species include:

- Indiana Bat (Myotis sodalis), Endangered
- Northern Long-eared Bat (Myotis septentrionalist), Threatened
- Roanoke Logperch (Percina rex), Endangered

<sup>6</sup> Ibid.

- Northeastern Bulrush (Scirpus ancistrochaetus), Endangered
- Smooth Coneflower (Echinacea laevigata), Endangered

A review of suitable habitat for the species known or potentially occurring in Roanoke County indicates that Roanoke logperch and northeastern bulrush require aquatic or wetland habitats that are not present at the project site. Potentially suitable habitat for the smooth coneflower, a sun-loving plant that depends on periodic fires to reduce shade, is also not present on the project site. Additionally, the closest known northern long-eared bat (NLEB) hibernacula, defined as locations where one or more bats have been detected during hibernation, is located approximately 13 miles northeast of airport property. Caves and mines frequently used by both the NLEB and Indiana bat for hibernation are not located on the project site. The wooded portion of the project site could provide summer roosting or foraging habitat for the NLEB. However, reproductive female Indiana bats form maternity colonies in wooded areas, typically roosting behind exfoliating bark of large, often dead, trees. This habitat does not occur on the project site.

The Virginia Fish and Wildlife Information Service (VaFWIS) interactive mapping application was also reviewed to identify any state threatened or endangered species known or likely to occur within a three-mile radius of the proposed project site. The VaFWIS Search Report identified 13 state threatened or endangered species (refer to **Attachment 2**) likely to occur in the vicinity of the project site, including 6 aquatic species, 6 bird/bat species, and 1 insect species. However, no observations of listed species were located within a ¼-mile radius of the project site, nor were predicted aquatic or terrestrial habitats for listed species identified.

- (2) Will the action have any long-term or permanent loss of unlisted plants or wildlife species?
  NO. The proposed 7.97-acre site is surrounded by existing airport and commercial development and based on review of the IPaC and VaFWIS database searches, no significant impacts to plants or wildlife are anticipated.
- (3) Will the action adversely impact any species of concern or their habitat?

  NO. Future development of a cargo facility would require tree clearing; however, based on review of the IPaC and VaFWIS database searches, no significant impacts to species of concern, including bats, are anticipated.
- (4) Will the action result in substantial loss, reduction, degradation, disturbance, or fragmentation of native species habitats or populations?
  - **NO**. The proposed 7.97-acre site is surrounded by existing airport and commercial development.
- (5) Will the action have adverse impacts on a species' reproduction rates or mortality rate or ability to sustain population levels?

NO

<sup>&</sup>lt;sup>7</sup> Virginia DWR, Northern Long-Eared Bat Winter Habitat & Roost Trees Application (February 11, 2021).

<sup>&</sup>lt;sup>8</sup> USFWS, Indiana Bat (*Myotis sodalis*) Draft Recovery Plan: Frist Version, April 2007, p. 7 (July 23, 2021)

(6) Are there any habitats, classified as critical by the federal or state agency with jurisdiction, impacted by the proposed project?

NO

(7) Would the proposed project affect species protected under the Migratory Bird Act? (If **Yes**, contact the local ADO).

**NO.** Although the IPaC report (refer to **Attachment 1**) lists several migratory birds that may occur in Roanoke County, the 7.97-acre site is surrounded by the existing airfield, airport development, and commercial development, minimizing the likelihood of migratory birds onsite. Furthermore, no bald or golden eagle nests are located on the site. The Migratory Bird Treaty Act prohibits the intentional taking, selling, or otherwise harming of migratory birds, their eggs, or nests. No impacts to birds protected by the Migratory Bird Treaty Act are anticipated to result from the Proposed Action and none would be intentional.

If the answer to any of the above is "Yes", consult with the USWFS and appropriate state agencies and provide all correspondence and documentation.

#### (C) CLIMATE

(1) Would the proposed project or alternative(s) result in the increase or decrease of emissions of Greenhouse gases (GHG)? If neither, this should be briefly explained and no further analysis is required and proceed to (D) Coastal Resources.

YES, increase. The proposed property acquisition would not affect aircraft operations at ROA. Although no tenant is currently identified for future development of the site, it is assumed that any increase in aircraft operations associated with development of a future cargo facility would fall within the ROA activity levels projected in the most recent aviation activity forecasts (approved February 6, 2020). These forecasts project a nominal 1.1 percent average compound growth rate in itinerant air carrier/commuter/air taxi operations from base year (2019) to +10 year (2029). Activity tonnage of cargo/mail is anticipated to increase at approximately 3 percent annually. Although it is currently unknown if the project site would be developed as an expansion of the existing cargo facilities located just to the east or for a new tenant, the future facility would not be anticipated to result in more than a minimal increase in total aircraft operations or a change in the size of aircraft operating at ROA. Applying the same 2.1 percent share of total operations (refer to Section 1. Introduction/Background) to the 2029 forecast operations, cargo activity would be anticipated to increase by 150 operations annually (or fewer than 3 operations per week) over the current estimated 1,144 operations, and only a portion of this activity increase would be attributable to a future expansion of cargo facilities at the project site. Additionally, a future air cargo facility would not be anticipated to generate an appreciable increase in vehicle trips over the approximately 125 vehicle trips per day that are associated with the existing use of the site. <sup>9</sup> Thus, no measurable change in GHG emissions would be anticipated.

(2) Will the proposed project or alternative(s) result in a net decrease in GHG emissions (as indicated by quantitative data or proxy measures such as reduction in fuel burn, delay, or flight operations)? A brief statement describing the factual basis for this conclusion is sufficient.

N/A

<sup>&</sup>lt;sup>9</sup> Based on review of Google earth historic aerial photography, vehicles present at the proposed site range from 51 to 67 between 2015 and 2019.

- (3) Will the proposed project or alternative(s) result in an increase in GHG emissions? Emissions should be assessed either qualitatively or quantitatively as described in 1050.1F Desk Reference or Aviation Emissions and Air Quality Handbook.
  - **YES.** As previously discussed (Air Quality, page 12), the project will result in construction and operation increases in GHG, but the increases will be below established *de minimis* thresholds and the construction emissions will be temporary.

#### (D) COASTAL RESOURCES

(1) Would the proposed project occur in a coastal zone, or affect the use of a coastal resource, as defined by your state's Coastal Zone Management Plan (CZMP)?

NC

(2) If **Yes**, is the project consistent with the State's CZMP? (If applicable, attach the sponsor's consistency certification and the state's concurrence of that certification).

N/A

(3) Is the location of the proposed project within the Coastal Barrier Resources System? **NO** (If **Yes**, and the project would receive federal funding, coordinate with the FWS and attach record of consultation).

N/A

#### (E) SECTION 4(f) RESOURCES

- (1) Does the proposed project have an impact on any publicly owned land from a public park, recreation area, or wildlife or waterfowl refuge of national, state, or local significance, or an historic site of national, state, or local significance? Specify if the use will be physical (an actual taking of the property) or constructive (i.e. activities, features, or attributes of the Section 4 (f) property are substantially impaired.) If the answer is "No," proceed to (F) Farmlands.
  - **NO**. No public park, recreation area, wildlife or waterfowl refuge or historic site is located in the vicinity of the Proposed Action. In an email dated January 15, 2021, the Virginia Department of Historic Resources (DHR) concurred that no architectural properties eligible for or listed in the National Register of Historic Places would be impacted by the Proposed Action (refer to **Attachment 4**).
- (2) Is a *De Minimis* impact determination recommended? If "yes", please provide; supporting documentation that this impact will not substantially impair or adversely affect the activities, features, or attributes of the Section 4 (f) property; a Section 106 finding of "no adverse effect" if historic properties are involved; any mitigation measures; a letter from the official with jurisdiction concurring with the recommended *de minimis* finding; and proof of public involvement. (See Section 5.3.3 of 1 a50.1F Desk Reference). If "No," stop development of this form and prepare a standard Environmental Assessment.

N/A

#### (F) FARMLANDS

Does the project involve acquisition of farmland, or use of farmland, that would be converted to non-agricultural use and is protected by the Federal Farmland Protection Policy Act (FPPA)? (If **Yes**, attach record of coordination with the Natural Resources Conservation Service (NRCS), including form AD-1006.)

**NO.** The FPPA does not apply to land already committed to "urban development or water storage" (i.e., airport developed areas) regardless of its importance as defined by NRCS. As ROA is within an Urbanized Area as depicted on the 2010 Census Urbanized Reference Map (see **Figure 4**), it is not subject to FPPA.

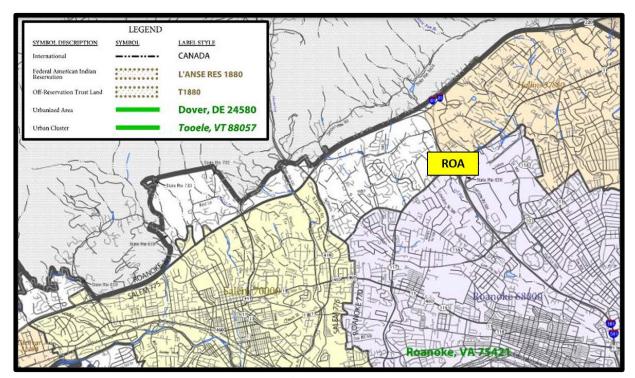


Figure 4, U.S. Census Urbanized Area Reference Map: Roanoke VA

#### (G) HAZARDOUS MATERIALS, SOLID WASTE, AND POLLUTION PREVENTION

(1) Would the proposed project involve the use of land that may contain hazardous materials or cause potential contamination from hazardous materials? (If Yes, attach record of consultation with appropriate agencies).

**YES**. A Phase I Environmental Site Assessment (ESA) was prepared for the site in July 2021, followed by a Subsurface Assessment. Both reports are included in **Attachment 3**. Although the project site/owner, John C. Nordt Company Inc, was identified in multiple databases reviewed for the Phase I ESA, the listings are associated with various registrations and permits for the site and not unresolved violations or releases. Listings include:

- Energy Recovery/Incineration Facility
- Underground Storage Tanks (USTs)
  - o One 4,000-gallon diesel fuel UST (installed 1984)
  - Two 10,000-gallon USTs (aviation gas and gasoline fuel, installed in 1984, removed in 1998)
- Resource Conservation and Recovery Act (RCRA) small quantity hazardous waste generator (220 pounds or less of hazardous waste generated per month and 2,200 pounds or less of hazardous waste accumulated at any time)
- Minor Air Permit

Also, during the site reconnaissance an ammonia above ground storage tank (AST) was identified in addition to vent pipes for the three USTs mentioned above. No evidence of a release or overfilling was observed.

Based on the results of the July 2021 ESA (**Attachment 3**), two Recognized Environmental Conditions (RECs) were identified:

- a jewelry facility has been in operation on the subject property since the 1980's, which has included the use of chemicals and heavy metals
- the above mentioned 4,000-gallon diesel UST was reportedly installed in 1984, updated in 1998 with new lines and equipment, and improved again recently with a new tank gauge and leak detection system; this UST in compliance with current regulations

No RECs were identified on adjoining properties.

The 2021 Phase I ESA recommends the following actions:

- 1. Complete limited subsurface sampling at a minimum of six locations downgradient from the on-site UST, as well as a vapor intrusion assessment in the interior and exterior of the building
- 2. Complete surveys for asbestos and lead based paint in on-site structures
- 3. Remove the ammonia AST, UST, incinerator/furnace, and other specialized equipment prior to change of use or demolition/construction.

Per these recommendations, subsurface sampling was conducted at the site on September 7, 2021. A total of six borings, ranging from 17 to 25 feet in depth, were taken in areas with the highest risk of contamination, including around the UST and in down gradient locations. No groundwater, nor petroleum staining or odors were observed in any of the borings. Soil and soil gas samples were collected and analyzed for total petroleum hydrocarbons (TPH)-diesel range organics (DRO), TPH-gasoline range organics (GRO), RCRA-8 Metals, and volatile organic compounds (VOCs). Of the RCRA-8 metals, arsenic exceeded the residential screening value at two locations and the industrial screening value in one location. The Subsurface Assessment report indicates these could be naturally occurring background concentrations, as no fill material was identified in the samples (refer to Attachment 3). Potential exposure at the depths encountered is considered low. Additionally, although combinations of 19 different VOCs were above laboratory detection limits in the four soil vapor samples collected, these VOC concentrations were all below the applicable residential and commercial/industrial screening levels for vapor intrusion. As indicated in the October 15, 2021, Subsurface Assessment report in Attachment 3, "based on the low concentrations of metals and VOCs reported in soil and soil vapor, impacts related to the UST and historical/current use of the property do not appear to have significantly impacted the subject site." Additionally, the commercial use of the site and availability of public water were cited in the determination that the risk to human health and the environment is acceptably low, thus no further investigation or corrective action is recommended.

Although there are currently no specific plans for the demolition or reuse of the existing office buildings on the property to be acquired, the draft ALP does indicate removal of these structures for cargo apron expansion (refer to **Figure 2**). It is important to note that although the development plans are uncertain, the contractor selected to construct the future cargo facility

would be responsible for demolition of the existing structures and proper removal of any potentially hazardous materials, including any potential asbestos or lead based paint, in accordance with all local, state, and federal guidelines. Additionally, the AST, UST, incinerator/furnace, and other specialized equipment would be removed from the site prior to demolition or construction activities and properly disposed. Although there are currently no plans for ground disturbance, if encountered during future development of the site, contaminated soils or hazardous materials would be removed and remediated in accordance with local, state, and federal guidelines.

- (2) Would the operation and/or construction of the project generate significant amounts of solid waste? If **Yes**, are local disposal facilities capable of handling the additional volumes of waste resulting from the project? 1
  - **NO.** Construction or daily operation of the proposed future development would not be anticipated to produce a significant amount of solid waste. Although there are currently no specific plans for the demolition or reuse of the existing office buildings on the site, the draft ALP does indicate removal of these structures for cargo apron expansion. As discussed previously, the contractor selected to construct the future cargo facility would be responsible for demolition of the existing structures and proper removal of any potentially hazardous materials in accordance with all local, state, and federal guidelines. Any merchantable trees, including pulpwood or saw timber, would be salvaged prior to the beginning of construction, and slash would be chipped/shredded and removed rather than being burned on-site. Solid waste generated during the project could be disposed of at the Roanoke County Landfill, located 5 miles southeast of the Airport.
- (3) Will the project produce an appreciable different quantity or type of hazardous waste? Will there be any potential impacts that could adversely affect human health or the environment?

## (H) HISTORIC, ARCHITECTURAL, ARCHEOLOGICAL, AND CULTURAL RESOURCES

(1) Describe any impact the proposed project might have on any properties listed in, or eligible for inclusion in the National Register of Historic Places. (Include a record of your consultation and response with the State or Tribal Historic Preservation Officer (S/THPO)).

Based on a review of the Virginia Cultural Resources Information System, there are no known archaeological sites, cemeteries, or historic structures or districts located on or adjacent to the project site. Historical aerial imagery shows that the structures present on the proposed site were built between 1982 and 1995, along with the structures on adjacent parcels. Aside from airport buildings, the only other structures within the viewshed of the proposed project are commercial businesses located south of Coulter Drive NW and New Life Christian Ministries located east of Airport Road NW.

In accordance with Section 106 of the *National Historic Preservation Act* (NHPA), project information was submitted to the Virginia Department of Historic Resources to initiate the Determination of Effect Coordination. In their email dated January 15, 2021, the VA DHR concurred that no architectural properties eligible for or listed on the National Register of Historic

Places would be impacted by the Proposed Action (refer to **Attachment 4**). No further consultation is necessary; however, the VA DHR should be contacted if the project changes.

(2) Describe any impacts to archeological resources as a result of the proposed project. (Include a record of consultation with persons or organizations with relevant expertise, including the S/THPO, if applicable).

The proposed site is partially wooded and has been previously impacted during construction of two on-site buildings and parking areas. In accordance with Section 106 of the NHPA, project information was submitted to the VA DHR to initiate the Determination of Effect Coordination. In their email dated January 15, 2021, the VA DHR concurred that no previously documented archaeological resources are located within the project area and, due to prior disturbance, it is unlikely that any intact deposits would be encountered during future development (refer to **Attachment 4**). No further consultation is necessary; however, the VA DHR should be contacted if the project changes or cultural materials are encountered during construction.

#### (I) LAND USE

(1) Would the proposed project result in other (besides noise) impacts that have land use ramifications, such as disruption of communities, relocation of residences or businesses, or impact natural resource areas?

**YES.** The proposed property acquisition is located on a partially developed/partially wooded site surrounded by existing Airport property. Development of this site would not result in disruption of communities, relocation of residences, or impacts to natural resource areas. The proposed site to be acquired is currently leased. The business relocation and 7.97 acres of property acquisition would be completed in accordance with the *Uniform Relocation and Assistance and Real Property Acquisition Policies Act of 1970*, as amended (Uniform Act). Those being relocated would receive the full benefits entitled under the Uniform Act, including fair market value compensation for the acquired property and equitable compensation normally associated with relocating. In accordance with Title VI of the Civil Rights Act of 1966, the FAA shall provide relocation advisory assistance to all eligible persons without discrimination. Review of the Roanoke Economic Development and City of Roanoke Owned Available Property websites indicates that sufficient buildings are available for lease or new development in close proximity to ROA. One such site is located approximately 1.45 miles to the west of Runway 6-24 and I-581 in the Frontage area of the master-planned Countryside development.

A 1979 plat of the Nordt property to be acquired identifies the northeast corner as being set aside for use as a retention pond. Based on coordination with City of Roanoke Planning, Building & Development staff, the 1979 restrictive covenant regarding a retention pond is unnecessary if the stormwater management requirements of State Code section 9VAC25-870-66 Water Quantity are met by the proposed development (refer to **Attachment 5**). There are no known restrictions on development of the site.

Furthermore, the Proposed Acquisition is consistent with the City of Roanoke's draft Comprehensive Plan, which includes "Support of the Roanoke-Blacksburg Regional Airport master plan as an action item for Policy 4: Ensure solid infrastructure is available to support commerce." <sup>10</sup>

- (2) Would the proposed project be located near or create a wildlife hazard as defined in FAA Advisory Circular 150/5200-33, "Wildlife Hazards On and Near Airports"?
  - **NO**. No aspects of the proposed property acquisition or future development would result in creation of a potential wildlife hazard near Roanoke-Blacksburg Regional Airport. As mentioned previously, the closest disposal facility is located 5 mile southeast of the Airport and thus, complies with the guidelines established in FAA AC 150/5200-33.
- (3) Include documentation to support sponsor's assurance under 49 U.S.C. § 47107 (a) (10), of the 1982 Airport Act, that appropriate actions will be taken, to the extent reasonable, to restrict land use to purposes compatible with normal airport operations.

Refer to sponsor's assurance included as **Attachment 6**. The Proposed Action is located adjacent to existing airport development, is zoned as Airport Development, and is compatible with airport activity.

#### (J) NATURAL RESOURCES AND ENERGY SUPPLY

What effect would the project have on natural resource and energy consumption? (Attach record of consultations with local public utilities or suppliers if appropriate)

Utility providers for ROA and the adjacent commercial development include:

- Electric by AEP Appalachian Power;
- Gas by Roanoke Gas Company; and,
- Water by Western Virginia Water Authority;

Consumption of natural resources and use of energy supplies is anticipated to be most noticeable during construction, with the clearing of approximately two acres of trees for site development and trips to/from the site by construction equipment and workers. Construction trips are anticipated to include 75 to 100 tractor trailer truck deliveries and 1,000 truck trips delivering construction materials, in addition to an average of 25 construction workers at the site daily. Spread out over the 15 to 18-month construction period, these trips would be anticipated to conservatively result in fewer than two tractor trailer deliveries to the site per week, approximately three trucks with construction materials per day, and approximately 50 daily vehicle trips by construction workers to/from the site [or less than half of the daily vehicle trips associated with the current use of the site, refer to Section 6(C)].

After completion of the future air cargo facility, natural resources and energy would be required for operation of the facility. Applying the same 2.1 percent share of total operations (refer to Section 1. Introduction/Background) to the 2029 forecast operations, cargo activity would be anticipated to increase by 150 operations annually (or fewer than 3 operations per week) over the current estimated 1,144 operations, and only a portion of this activity increase would be attributable to a future expansion of cargo facilities at the project site.

<sup>&</sup>lt;sup>10</sup> City Plan 2040, Roanoke City 20 Year Comprehensive Plan, Planning Commission Draft, p. 95, <a href="https://planroanoke.org/city-plan-2040/">https://planroanoke.org/city-plan-2040/</a> (June 21, 2021).

Based on these projections, the Proposed Action would not be anticipated to exceed available or future energy supplies or consume significant natural resources during construction or operation of future cargo facilities at the site.

#### (K) NOISE AND NOISE-COMPATIBLE LAND USE

Will the project increase noise by DNL 1.5 dB or more for a noise sensitive area that is exposed to noise at or above the DNL 65 dB noise exposure level, or that will be exposed at or above the DNL 65 dB level due to a DNL 1.5 dB or greater increase, when compared to the no action alternative for the same timeframe? (Use AEM as a screening tool and AEDT 2b as appropriate. See FAA Order 1050.1F Desk Reference, Chapter 11, or FAA Order 1050.1F, Appendix B, for further guidance). Please provide all information used to reach your conclusion. If yes, contact your local ADO.

**NO.** Review of the 20-year noise contours (2029) for ROA indicates that the 65 dBA noise contour is almost entirely located on existing airport property (refer to **Figure 5**). Land use in the off-airport areas is identified as Airport Development or Vacant. No Residential areas would be impacted.

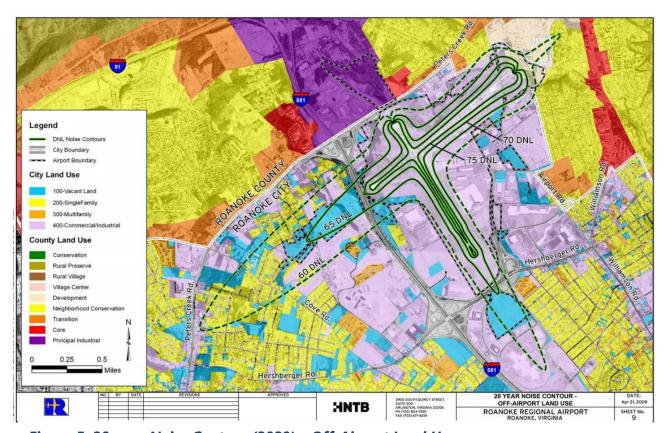


Figure 5: 20-year Noise Contour (2029) - Off-Airport Land Use

The Proposed Action is not anticipated to result in use of the Airport by larger aircraft. UPS currently operates the Boeing 757-200, which is also designated as the critical aircraft at ROA. As described previously, it is assumed that any increase in aircraft operations associated with future development of the site as an air cargo facility would be accounted for within the activity levels projected in the most recent ROA aviation activity forecasts (February 6, 2020). These forecasts project a nominal 1.1 percent average compound growth rate in itinerant air carrier/commuter/air

taxi operations from base year (2019) to +10 year (2029). As described previously, applying the same 2.1 percent of total operations to the 2029 forecast operations, cargo activity would be anticipated to increase by only 150 total operations annually (or fewer than 3 operations per week) over the current estimated 1,144 annual operations and only a portion of this activity increase would be attributable to a future expansion of cargo facilities at the project site. At approximately 2 percent of the total annual operations at ROA, 150 additional operations would have a minimal impact on ROA's noise contours.

Noise impacts may result from the future construction of an air cargo building, apron expansion, and truck dock/vehicular parking lot; however, these impacts would be temporary in nature and their degree of impact would subside as construction concludes. Construction of the proposed cargo development is anticipated to take 15 to 18 months.

Noise impacts during construction are primarily associated with an increase in ambient noise levels from the construction equipment. Typical noise levels generated by different types of construction equipment are presented in **Table 1**.

Table 1 Noise Level (dBA) for Construction Equipment			
EQUIPMENT	dBA Leq @ 50 feet		
Front Loader	79		
Back Hoe	85		
Dozer	80		
Tractor	80		
Grader	85		
Truck	91		
Paver	89		
Concrete Mixer	85		
Crane	83		
Pump	76		
Generator	78		
Compressor	81		
Pile Driver	100		
Jackhammer	88		
Rock Drill	98		
Saw	78		

**SOURCE:** Grant, Charles A. and Reagan, Jerry, A., *Highway Construction Noise: Measurement, Prediction and Mitigation.* 

Above 65 dBA, noise sensitive land uses, such as residential, are typically discouraged. The project site is located within a business and industrial area immediately adjacent to the airport. The closest residence is located approximately 0.35 mile (1,850 feet) east. Distance would rapidly attenuate noise, and it is not anticipated that construction would occur close enough to existing residential areas or sensitive receptors to cause disturbances.

### (L) SOCIOECONOMICS, ENVIRONMENTAL JUSTICE, and CHILDREN'S HEALTH and SAFETY RISKS

(1) Would the project cause an alteration in surface traffic patterns, or cause a noticeable increase in surface traffic congestion or decrease in Level of Service?

**YES.** Additional vehicle trips would be anticipated to result from future construction of a cargo facility at the proposed site. However, surface traffic related to the proposed future cargo development would be replacing existing vehicular use of the site, or approximately 125 vehicle trips per day.<sup>11</sup> Future vehicular use of the site would be anticipated to be similar to existing traffic patterns and congestion at ROA.

The proposed site provides convenient vehicular access to I-581 via Airport Road NW (SR 118) and Peters Creek Road (SR 117) that is currently used by trucks traveling to and from the adjacent UPS and FedEx cargo facilities. As depicted in **Figure 4**, Airport Road NW has an AADT that ranges from 12,000 vehicles near Peters Creek Road to the north, to 6,200 vehicles near Williamson Road to the south. Airport Road NW is a principal arterial with a left turn lane and a traffic signal to the north at the Airport Road/Peters Creek Road intersection and a right yield lane and traffic signal at the Airport Road NW/Williamson Road intersection to the south. Maneuverability, delays, and travel speed can affect Level of Service (LOS) for an arterial. Expansion of the adjacent cargo facilities or addition of a new cargo tenant would not be anticipated to impact the LOS of Airport Road NW, since the future cargo development would be replacing approximately 125 existing vehicle trips at the site and due to travel on the nearby roadway network being facilitated by existing turn lanes and traffic signals.

Additional vehicle trips would be anticipated during the future 15 to 18-month construction period, as construction workers travel to and from the site. Construction trips are anticipated to include 75 to 100 tractor trailer truck deliveries and 1,000 truck trips delivering construction materials, in addition to an average of 25 construction workers at the site daily. Spread out over the 15 to 18-month construction period, these trips would be anticipated to conservatively result in fewer than two tractor trailer deliveries to the site per week, approximately three trucks with construction materials per day, and approximately 50 daily vehicle trips by construction workers to/from the site [or less than half of the daily vehicle trips associated with the current use of the site, refer to Section 6(C)]. These impacts would be temporary in nature (15 to 18 months), ending when construction concludes, and would not be anticipated to result in significant traffic congestion in the vicinity of the airport.

(2) Would the project cause induced, or secondary, socioeconomic impacts to surrounding communities, such as changes to business and economic activity in a community; impact public service demands; induce shifts in population movement and growth, etc.?

**NO.** Although development of a future air cargo facility would have a positive economic impact on ROA and the community, no significant induced or secondary impacts would be anticipated. The proposed parcel acquisition and future air cargo facility would be surrounded by existing

<sup>&</sup>lt;sup>11</sup> Based on review of Google earth historic aerial photography, vehicles present at the proposed site range from 51 to 67 between 2015 and 2019.

Airport development and commercial businesses and would not impact public service demands or induce shifts in population growth.

The proposed site is currently leased by a jewelry manufacturer. This existing business would be relocated because of the Proposed Action. The business relocation and 7.97 acres of property acquisition would be completed in accordance with the *Uniform Relocation and Assistance and Real Property Acquisition Policies Act of 1970*, as amended (Uniform Act). Those being relocated would receive the full benefits entitled under the Uniform Act, including fair market value compensation for the acquired property and equitable compensation normally associated with relocating. Additionally, review of the Roanoke Economic Development and City of Roanoke Owned Available Property websites indicates that sufficient buildings are available for lease or new development near ROA. One such site is located approximately 1.45 miles to the west of Runway 6-24 and I-581 in the Frontage area of the master-planned Countryside development. No significant negative economic impacts are anticipated.

- (3) Would the project have a disproportionate impact on minority and/or low-income communities? Consider human health, social, economic, and environmental issues in your evaluation. Refer to DOT Order 5610.2(a) which provides the definition for the types of adverse impacts that should be considered when assessing impacts to environmental justice populations.
  - **NO**. The proposed site is surrounded by Airport development and existing commercial businesses and would not result in any residential relocations or other impacts (refer to Section "K", Noise and Noise-Compatible Land Use).

Regarding environmental justice populations, demographic and income data was reviewed using the USEPA's EJScreen tool (refer to **Attachment 7**) within a 1/2-mile radius of the site, which encompasses the eastern portion of the Airport and nearby residential development. EJScreen data for the project site was compared with Virginia and the U.S. Census Bureau's data for Roanoke City. As shown in **Table 2**, the percentage of minority populations in the vicinity of the proposed site are lower than both Roanoke City and Virginia, while the percentage of low income populations in the vicinity of the proposed site are higher than both Roanoke City and Virginia. No disproportionate impacts to environmental justice populations are anticipated to result from the Proposed Action, as impacts would be limited to areas immediately adjacent to the site and airport property. The closest residence is located approximately 0.3 mile east of the site, off of Anchor Drive.

Table 2 SOCIOECONOMIC DATA				
Statistic	Project Vicinity (within 1/2 mile radius)*	Roanoke City <sup>+</sup>	Virginia*	
Minority Population (%)	27	39	38	
Low Income (%)	35	20.6	26	

#### Sources.

\*EJScreen 2014 – 2018 American Community Survey (https://ejscreen.epa.gov/mapper/ejscreen\_SOE.aspx) \*U.S. Census Bureau (accessed via Census Data Explorer website: https://data.census.gov/cedsci/) (4) Would the project have the potential to lead to a disproportionate health or safety risk to children?

NO

If the answer is "YES" to any of the above, please explain the nature and degree of the impact. Also provide a description of mitigation measures which would be considered to reduce any adverse impacts.

N/A

#### (M) VISUAL EFFECTS INCLUDING LIGHT EMISSIONS

- (1) Would the project have the potential to create annoyance or interfere with normal activities from light emissions for nearby residents?
  - **NO**. Light emissions associated with the proposed future development would not create an annoyance for adjacent properties. In addition, the proposed site is located approximately 0.3 mile (1.850 feet) from the closest residence and would be buffered by a stand of trees.
- (2) Would the project have the potential to affect the visual character of nearby areas due to light emissions?
  - **NO.** The proposed parcel acquisition and future development would be similar to the existing development on adjacent properties.
- (3) Would the project have the potential to block or obstruct views of visual resources?

If the answer is "YES" to any of the above, please explain the nature and degree of the impact using graphic materials. Also provide a description of mitigation measures which would be considered to reduce any adverse impacts.

## (N) WATER RESOURCES (INCLUDING WETLANDS, FLOODPLAINS, SURFACE WATERS, GROUNDWATER, AND WILD AND SCENIC RIVERS)

#### (1) WETLANDS

- (a) Does the proposed project involve federal or state regulated wetlands or non-jurisdictional wetlands? (Contact USFWS or appropriate state natural resource agencies if protected resources are affected) (Wetlands must be delineated using methods in the US Army Corps of Engineers 1987 Wetland Delineation Manual. Delineations must be performed by a person certified in wetlands delineation. Document coordination with the resource agencies).
  - **NO.** A wetland investigation was conducted at the project site on October 28, 2021, by a qualified biologist. No jurisdictional wetlands, or other waters of the U.S. (i.e., streams, ponds, etc.) are present on the site (refer to **Attachment 8**). As described previously, the site consists primarily of maintained turf grass and two commercial buildings with associated impervious parking areas located in the central and southern portions of the site. The northern portion of the site is a forested stand dominated by American elm, black walnuts, and maple trees.
- (b) If yes, does the project qualify for an Army Corps of Engineers General permit? (Document coordination with the Corps).

N/A

- (c) If there are wetlands impacts, are there feasible mitigation alternatives? Explain. **N/A**
- (d) If there are wetlands impacts, describe the measures to be taken to comply with Executive Order 11990, Protection of Wetlands.

N/A

#### (2) FLOODPLAINS

(a) Would the proposed project be located in, or would it encroach upon, any 100-year floodplains, as designated by the Federal Emergency Management Agency (FEMA)?

**NO** (refer to **Attachment 9**)

- (b) If Yes, would the project cause notable adverse impacts on natural and beneficial floodplain values as defined in Paragraph 4.k of DOT Order 5620.2, *Floodplain Management and Protection?*N/A
- (c) If Yes, attach the corresponding FEMA Flood Insurance Rate Map (FIRM) and describe the measures to be taken to comply with Executive Order 11988, including the public notice requirements.

N/A

#### (3) SURFACE WATERS

- (a) Would the project impact surface waters such that water quality standards set by Federal, state, local, or tribal regulatory agencies would be exceeded <u>or</u> would the project have the potential to contaminate a public drinking water supply such that public health may be adversely affected?
  - **NO.** There are no surface waters located on or near the proposed site. The closest body of water is Deer Branch Creek, which is located approximately 1 mile east of the project site.
- (b) Would the water quality impacts associated with the project cause concerns for applicable permitting agencies or require mitigation in order to obtain a permit?
  - **NO**. The proposed project would be constructed in accordance with ROA's existing stormwater pollution prevention plan (SWPPP) and National Pollutant Discharge Elimination Systems (NPDES) permit, which will continue to protect water quality in the vicinity of the airport. During construction, sediment transport and potential impacts to off-site surface waters would be minimized by implementing Best Management Practices (BMPs), such as silt fencing and the use of check dams in ditches to catch sediment. In addition, efforts would be made to schedule construction operations to minimize the exposure of excavated areas and re-vegetate these areas as soon as possible after grading.

If the answer to any of the above questions is "Yes", consult with the USEPA or other appropriate Federal and/or state regulatory and permitting agencies and provide all agency correspondence.

N/A

#### (4) GROUNDWATER

(a) Would the project impact groundwater such that water quality standards set by Federal, state, local, or tribal regulatory agencies would be exceeded or would the project have the potential to

contaminate an aquifer used for public water supply such that public health may be adversely affected?

NO

(b) Would the groundwater impacts associated with the project cause concerns for applicable permitting agencies or require mitigation in order to obtain a permit?

N/A

(c) Is the project to be located over an EPA-designated Sole Source Aquifer?

NO

If the answer to any of the above questions is "Yes", consult with the USEPA or other appropriate Federal and/or state regulatory and permitting agencies and provide all agency correspondence as an attachment to this form.

N/A

#### (5) WILD AND SCENIC RIVERS

Would the proposed project affect a river segment that is listed in the Wild and Scenic River System or Nationwide River Inventory (NRI)? (If Yes, coordinate with the jurisdictional agency and attach record of consultation).

**NO**. There are no surface waters located on or near the proposed site. The closest surface water is Deer Branch Creek, which is located approximately 1 mile east of the project site. Deer Branch Creek and Carvin Creek join and meet Tinker Creek approximately 2.25 miles southeast of the proposed site. None of these surface waters are classified as a Wild and Scenic River or included in the National River Inventory.

#### (O) CUMULATIVE IMPACTS

Discuss impacts from past, present, and reasonably foreseeable future projects both on and off the airport. Would the proposed project produce a cumulative effect on any of the environmental impact categories above? Consider projects that are connected and may have common timing and/or location. For purposes of this Form, generally use 3 years for past projects and 5 years for future foreseeable projects.

**NO**. The proposed Nordt Property parcel acquisition and future air cargo development is unlikely to contribute to any significant adverse cumulative impacts.

The cumulative impact analysis under NEPA requires the evaluation of a Proposed Action's direct and indirect impacts on a particular resource to determine if those effects in combination with the effects of other projects on the same resource would be cumulatively significant. Accordingly, the resources of concern relative to the proposed parcel acquisition and future development include potential water quality impacts associated with construction of additional impervious surfaces and increased stormwater runoff, as well as temporary impacts during construction.

Recent residential, commercial, and industrial development in the vicinity of the Airport has been limited. Population growth in Roanoke County has been slow, increasing 2.96 percent from 2010

to 2019, and this trend is expected to increase over the next 10 years. 12

Development pressure in the vicinity of the proposed project would not be anticipated to be high. Recent development in the vicinity of the Airport includes two large apartment buildings constructed on Carefree Lane in approximately 2019. Additional recent residential development in this area includes multiple condominiums on the adjacent Village Green Drive. These developments are located approximately 0.75 mile northeast of the Proposed Action, on the opposite side of Deer Branch Creek. The Virginia Department of Transportation website was also reviewed, however, no roadway improvement projects in the vicinity of ROA were identified. Two additional lanes are under construction on I-81 between Exits 141 and 143, however, this work is approximately two miles northwest of ROA.

Development projects at the Roanoke-Blacksburg Regional Airport within the past three years have consisted primarily of runway and taxiway rehabilitations, which did not result in the addition of new impervious surfaces at ROA.

The current Seven-Year Capital Improvement Program at ROA includes over 50 proposed projects. From that list, **Table 3** includes the proposed improvements involving ROA pavements or airfield construction, as these projects could add impervious surfaces or change aircraft operations at ROA.

Та	ble 3				
ROA CAPITAL IMPR	ROVEMEN'	T PROGRA	M		
Pavement and Impe	rvious Sur	face Proje	ects		
-	PLANNED CONSTRUCTION				
CAPITAL PROJECTS	FY 2021	FY 2022		FY2024	FY2025
Replace RW 34 EMAS			Х		
Improve RW 6-24 Safety Areas (Modified EMAS)			Х	Х	Χ
Rehab Taxiway A					Х
Rehab Taxiway G, G1 & N Hold Apron	Х				
Rehab Runway 6-24					Х
Runway 24 Tunnel Rehab			Х		Χ
Rehabilitate Cargo Road			Х		
Rehabilitate Building 31 & ARFF Pavement			Х		
Rehabilitate GA Loop Road			Х		
Terminal Public Parking	Х	Х			
New Hangar Development	Х				
Rehabilitate FBO Parking Lot & Access Road	Х				
Reconstruct Building 5 Pavement			Χ		

Potential cumulative impacts to resources of concern identified in review of the Proposed Action are evaluated in the following sections in terms of the previously discussed past, present, and reasonably foreseeable future projects at ROA or nearby.

Effective 11/19/2015

28

<sup>&</sup>lt;sup>12</sup> City of Roanoke, Municipal Auditing Department, "Annual Simplified Comparative Report: 2019," <a href="https://www.roanokeva.gov/DocumentCenter/View/15070/2019-Annual-Simplified-Comparative-Report">https://www.roanokeva.gov/DocumentCenter/View/15070/2019-Annual-Simplified-Comparative-Report</a>.

#### **Water Quality**

Cumulatively, no significant water quality impacts are anticipated as the project will be constructed in accordance with ROA's existing stormwater pollution prevention plan (SWPPP) and National Pollutant Discharge Elimination Systems (NPDES) permit. Sediment and erosion control measures and BMPs would be implemented for current and future construction projects, which would help ensure that water quality conditions in nearby Deer Branch Creek and associated tributaries are not impacted.

#### Noise

None of these past, present, and reasonably foreseeable future projects at ROA or in the vicinity, increase airport capacity or result in additional aircraft operations. Therefore, these projects would have no impact on ROA's noise environment when considered cumulatively with the minimal potential increase in total aircraft operations associated with the Proposed Action and future development of an air cargo facility (refer to Section "K", Noise and Noise-Compatible land Use). Due to the existing commercial, industrial/manufacturing, and airport land uses in the area, construction noise impacts would not be anticipated to result in significant impacts.

#### **Air Quality**

As discussed above, none of the past, present, and reasonably foreseeable future projects would increase airport capacity or result in additional aircraft operations. Therefore, when considered cumulatively with the Proposed Action and future development of an air cargo facility (refer to Section "A", Air Quality), emissions associated with these past, present, and reasonably foreseeable future projects would be anticipated to remain below established *de minimis* thresholds.

#### 7. PERMITS

List all required permits for the proposed project. Has coordination with the appropriate agency commenced? What feedback has the appropriate agency offered in reference to the proposed project? What is the expected time frame for permit review and decision?

Permits and approvals for the Proposed Action include:

Table 4 Approvals Obtained during Environmental Assessment				
REVIEW	APPROVAL REQUESTED	AGENCY	COMMENTS	
Restrictive Covenant on Parcel	Approval	City of Roanoke Planning, Building & Development Department	Meeting stormwater requirements in State Code section 9VAC25- 870-66 supersedes covenant on 1979 plat	
Section 106 of National Historic Preservation Act	Concurrence	VA Department of Historic Resources, Office of Review and Compliance	Finding of No Historic Properties Affected issued	

Table 5 Permits/Approvals Anticipated after Environmental Assessment					
APPROVAL PROJECT PHASE REVIEW REQUIRED AGENCY ANTICIPATED					
NPDES Permit for Construction Activities (includes SWPPP and SWM Plan)	Permit	VA Department of Environmental Quality	Design		
Erosion and Sediment Control Plans	Approval	City of Roanoke	Design		
Land Disturbance Permit	Permit	City of Roanoke	Construction		

The draft Short Form EA was submitted to the Department of Environmental Quality (DEQ), Office of Environmental Impact Review (OEIR) for distribution and review by multiple state agencies, affected localities, and planning district commissions. Comments were provided by several divisions of DEQ, as well as the Department of Conservation and Recreation, Department of Health, Department of Historic Resources, and Department of Aviation.

The overall conclusion of the DEQ review was that:

Provided activities are performed in accordance with the recommendations which follow in the Environmental Impacts and Mitigation section of this report, the Proposed Action is unlikely to have significant effects on ambient air quality, important farmland, forest resources, and wetlands. It is unlikely to adversely affect species of plants or insects listed by state agencies as rare, threatened, or endangered.

**Table 6** summarizes the recommendations and requirements provided in the DEQ review, with the complete document included in **Attachment 10**.

Table 6				
RESOURCE	Summary of Regulatory and Coordination Needs RESOURCE RECOMMENDATIONS AND REQUIREMENTS			
Erosion and Sediment Control and Stormwater Management	<ul> <li>As the project will involve land-disturbing activity of 10,000 square feet or more, ROA will be responsible for submitting a project-specific erosion and sediment control (ESC) Plan; requirements should be coordinated with the City of Roanoke Department Planning, Building and Development at (540) 853-5796</li> <li>Depending on local requirements, a Stormwater Management (SWM) Plan may be required</li> <li>ROA will be required to apply for registration coverage under the General Permit for Discharges of Stormwater from Construction Activities and develop a project-specific stormwater pollution prevention plan (SWPPP); requirements should be coordinated with the City of Roanoke Department Planning, Building and Development at (540) 853-5796</li> </ul>			
Air Quality	<ul> <li>All reasonable precautions should be taken to limit emissions of oxides of nitrogen (NOx) and volatile organic compounds (VOCs), principally by controlling or limiting the burning of fossil fuels</li> <li>Fugitive dust must be kept to a minimum by using control methods outlined in 9 VAC 5- 50-60 et seq. of the Regulations for the Control and Abatement of Air Pollution</li> <li>If construction of the project involves open burning, contact Roanoke fire officials for information on any local requirements</li> <li>Use of fuel burning equipment (e.g., chippers and generators) may require permitting from DEQ in accordance with 9 VAC 5-80, Article 6, Permits for New and Modified Sources; contact the DEQ-BRRO, Paul Jenkins at (540) 562-6822 or paul.jenkins@deq.virginia.gov</li> </ul>			
Solid and Hazardous	If evidence of a petroleum release is discovered on site, it must be reported to DEQ-BRRO. Any soil, sediment or groundwater that is suspected of contamination or wastes that are generated must be			

Table 6			
Summary of Regulatory and Coordination Needs			
RESOURCE	RECOMMENDATIONS AND REQUIREMENTS		
Waste Management	tested and disposed of in accordance with applicable federal, state, and local laws and regulations; contact DEQ-BRRO, David Miles at (540) 562-6741 or david.miles@deq.virginia.gov, concerning testing requirements and the location of suitable waste management facilities  • Petroleum-contaminated soils and groundwater that is generated during project implementation must be characterized and disposed of properly  • Removal of the UST prior to construction or if petroleum-contaminated soils or water are encountered during excavation, contact DEQ-BRRO, David Miles at (540) 562-6741 or david.miles@deq.virginia.gov.  • Any structures to be demolished must be thoroughly inspected for the presence of asbestos; upon classification as friable or non-friable, all asbestos-containing material shall be disposed of in accordance with the Virginia Solid Waste Management Regulations (9 VAC 20-81 et seq.) and transported in accordance with the Virginia regulations governing Transportation of Hazardous Materials (9 VAC 20-110-10 et seq.). Contact the DEQ-BRRO, David Miles at (540) 562-6741 or david.miles@deq.virginia.gov and the Department of Labor and Industry, Doug Wiggins at (540) 562-3580, ext. 131 or richard.wiggins@doli.virginia.gov for additional information  • DEQ-DLPR recommends the implementation of pollution prevention principles, including the reduction, reuse, and recycling of all solid wastes generated. All generation of hazardous wastes should be minimized and handled appropriately		
Pesticides and Herbicides	DEQ recommends that the use of herbicides or pesticides for construction or landscape maintenance should be in accordance with the principles of integrated pest management.		
Natural Heritage Resources	<ul> <li>DCR-DNH has concluded that the proposed project will not affect any documented state-listed plants or insects at the site; Contact DCR-DNH, Rene Hypes at (804) 371-2708 or rene.hypes@dcr.virginia.gov, for updated information on natural heritage resources if the scope of the project changes and/or six months passes before the project is implemented</li> <li>Access the Virginia Fish and Wildlife Information Service database or contact DWR, Amy Martin at (804) 367-2211 or amy.martin@dwr.virginia.gov, for additional information on wildlife and listed species in the vicinity of the project.</li> <li>Should it be determined that karst features would be impacted by the proposed project, contact the DCR-DNH Karst Protection Coordinator, Wil Orndorff at (540) 230-5960 or wil.orndorff@dcr.virginia.gov, with detailed location information and copies of design specifications of impacted sinkholes or cave openings</li> </ul>		

#### 8. MITIGATION

Describe those mitigation measures to be taken to avoid creation of significant impacts to a particular resource as a result of the proposed project, and include a discussion of any impacts that cannot be mitigated.

**N/A**. No significant impacts have been identified; thus, no mitigation is proposed. BMPs would be implemented as appropriate during construction to prevent impacts to water quality and an increase in stormwater quantity.

#### 9. PUBLIC INVOLVEMENT

Describe the public review process and any comments received. Include copies of Public Notices and proof of publication.

The draft Short Form EA was made available to the public for a 30-day review period online at <a href="https://www.flyroa.com/airport-info">https://www.flyroa.com/airport-info</a> and at South County Library, 6303 Merriman Road, Roanoke. Notice of the availability of the Draft EA was also be advertised in the *Roanoke Times* (refer to **Attachment 11**). No public comments were received.

#### 10. LIST OF ATTACHMENTS

#### **Attachment**

- 1 USFWS IPaC
- 2 VaFWIS Search Report
- 3 Phase I ESA, Recommendations, and Subsurface Assessment
- 4 VA DHR Coordination
- **5 Restrictive Covenant Coordination**
- **6 Sponsor's Assurance**
- 7 NEPAssist Environmental Justice Screen
- 8 Waters of the U.S. Investigation Report
- 9 FEMA Floodplain Map
- **10 DEQ Review Comments**
- 11 Public Involvement

Project Title: Proposed Property Acquisition and Future Air Cargo Development Identifier: ROA

#### 11. PREPARER CERTIFICATION

I certify that the information	I have provided a	above is, to the b	best of my kn	lowledge, correct.
--------------------------------	-------------------	--------------------	---------------	--------------------

Laura M Stevens	December 2, 2021
Signature	Date
Laura M. Stevens, AICP	
Name	
Senior Environmental Planner	
Title	
Parrish and Partners, LLC	(803) 978-7611
Affiliation	Phone #

#### 12. AIRPORT SPONSOR CERTIFICATION

I certify that the information I have provided above is, to the best of my knowledge, correct. I also recognize and agree that no construction activity, including but not limited to site preparation, demolition, or land disturbance, shall proceed for the above proposed project(s) until FAA issues a final environmental decision for the proposed project(s), and until compliance with all other applicable FAA approval actions (e.g., ALP approval, airspace approval, grant approval) and special purpose laws has occurred.

Signature furers	
David Jeavons, CPA	
Name	
Director of Finance & Administration	
Title	
Roanoke Regional Airport Commission	(540) 362-1999_x 284
Affiliation	Phone #